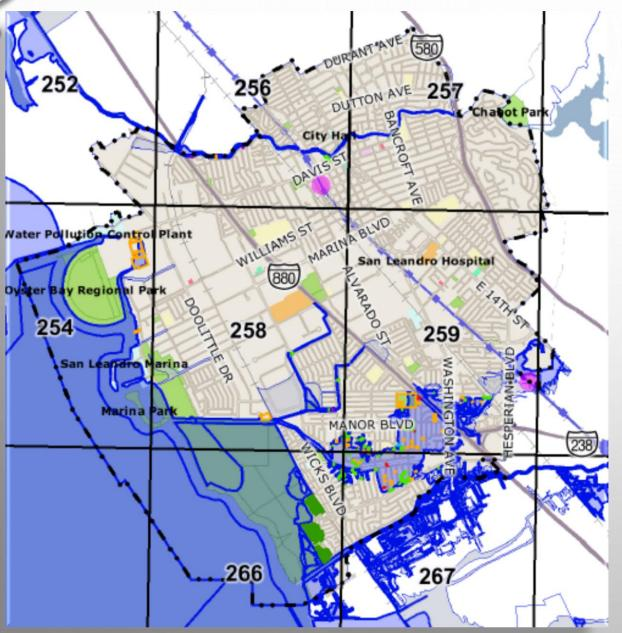


CITY COUNCIL - NOVEMBER 16, 2015

SAN LEANDRO POLICE DEPARTMENT
SAN LEANDRO PUBLIC WORKS DEPARTMENT
ALAMEDA COUNTY FIRE DEPARTMENT

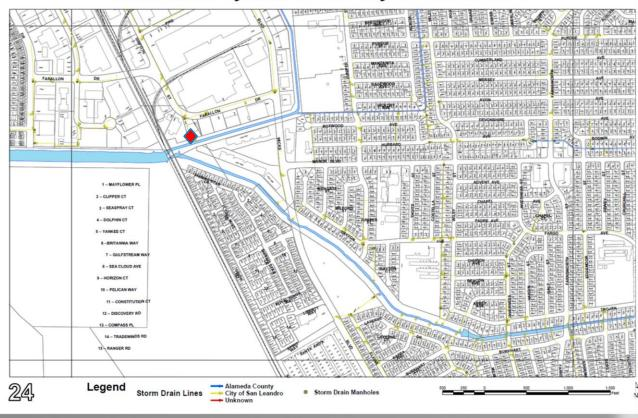
WHAT WE'VE DONE/WHAT WE'RE DOING

- ANNUAL CLEAN-OUT OF V-DITCHES ON PRIVATE PROPERTIES (MOSTLY IN BAY-O-VISTA AREA;
 COMPLETED)
- ANNUAL CLEANING OF ALL STORM DRAINS (WORK SHOULD BE COMPLETED BY THE END OF JANUARY)
- THE WPCP SEES FLOWS INCREASE FROM 5 MGD TO 22 MGD; NEW ON-SITE STORAGE AND PUMPING SYSTEMS SHOULD HELP DURING STORM EVENTS
- SANITARY AND STORM LIFT STATION PREPARATION
- WPCP STAFF TRAINING/PREPAREDNESS
 - Pump Bypass procedures
 - CAL WARN MUTUAL ASSISTANCE PROTOCOLS
 - CROSS-TRAINING OF WPCP OPERATORS WITH EBDA (WE ARE CALL-OUT STAFF FOR EBDA)
 - CLASS-ROOM AND FIELD TRAINING ON NEW DIVERSION PROTOCOLS, STORAGE AND RETURN SYSTEMS
 - Re-writing Wet Weather Standard Operating Procedure (SOP)
 - REVIEW AND LESSONS LEARNED FROM PREVIOUS STORM EVENTS
- SETTING UP OPEN PO WITH LOCAL CONSTRUCTION CONTRACTOR TO PROVIDE ON-CALL



2009 FEMA Data

Storm Drain System for the City of San Leandro





- Wicks Storm Station
- Neptune/Marina

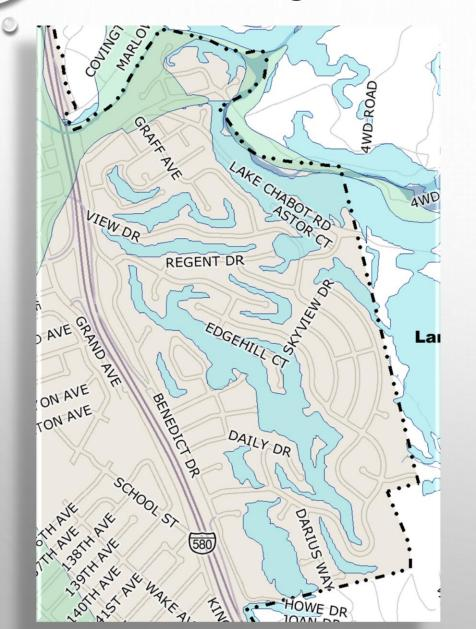
WHAT ARE KING TIDES?

- WHILE THE TERM 'KING TIDE' ISN'T A SCIENTIFIC TERM, IT IS USED TO DESCRIBE AN ESPECIALLY HIGH TIDE EVENT, WHEN THERE IS ALIGNMENT OF THE GRAVITATIONAL PULL BETWEEN SUN AND MOON
- WHEN KING TIDES OCCUR DURING CYCLONES, FLOODS OR STORMS, WATER LEVELS CAN RISE TO HIGHER LEVELS AND HAVE THE POTENTIAL TO CAUSE GREATER DAMAGE TO PROPERTY AND THE COASTLINE
- THE KING TIDES ARE NO MORE THAN THE VERY HIGHEST TIDES THAT OCCUR AT EACH PLACE. THEY:
 - OCCUR NATURALLY AND REGULARLY
 - ARE PREDICTABLE AND EXPECTED
 - ARE NOT AN EVERY DAY OCCURRENCE



2015/2016 King Tides Season Dates

- NOVEMBER 24, 25, AND 26, 2015
- DECEMBER 22, 23, AND 24, 2015
- JANUARY 21 AND 22, 2016



- LANDSLIDE HAZARDS PRIMARILY ON PRIVATE PROPERTY (FROM SEISMIC EVENT AS WELL AS SURFACE WATER (RAIN) RUN-OFF)
- Public Works maintains (cleans out annually) private v-ditches for conveyance of storm waters; and maintains Geologic Hazard Abatement District (GHAD) resulting from Hillside Homes that slid in 1998
- PW STAFF HAS RECENTLY PERFORMED PREVENTATIVE ROAD MAINTENANCE ON LAKE CHABOT ROAD, BETWEEN SANDELIN AND ASTOR

WHAT RESIDENTS/BUSINESSES CAN DO

STORM DRAINS HAVE LIMITED CAPACITY AND LOCALIZED FLOODING MAY OCCUR IN LOW-LYING AREAS AND/OR AT HIGH TIDES DURING AN INITIAL DOWNPOUR. PROPERTY OWNERS CAN HELP BY:

- CHECKING DRAINAGE SYSTEMS AND REMOVING DEBRIS AS NECESSARY
- COLLECT AND PROPERLY DISPOSE OF HEAVY LEAF FALLS BEFORE STORMS OCCUR
- REMOVE LEAVES/DEBRIS FROM STORM DRAIN INLETS WITH A RAKE OR SHOVEL
- USE SANDBAGS AND PLASTIC SHEETING TO PROTECT FLOOD-PRONE ENTRANCES TO HOMES



WHAT RESIDENTS/BUSINESSES CAN DO






TREE CREWS RESPOND TO DOWNED TREES/LIMBS BASED ON THE SERIOUSNESS OF THE HAZARD. DURING A STORM, PRIORITY IS GIVEN TO REMOVING TREES/LIMBS FROM STREETS/SIDEWALKS. CREWS WILL ALSO PRIORITIZE STREET TREE/LIMB REMOVAL FROM HOMES, CARS AND POWER LINES

- CLEAN-UP OF PRIVATELY-OWNED TREES/LIMBS IS THE RESPONSIBILITY OF THE OWNER, WHETHER THE CLEAN-UP IS ON THE OWNER'S PROPERTY OR NEIGHBORING PROPERTY, INCLUDING CITY PROPERTY
- PROPERTY OWNERS SHOULD CONTACT PRIVATE TREE COMPANIES,
 THEIR INSURANCE COMPANY, AND PG&E DIRECTLY IF THEIR PRIVATE
 TREE FALLS AND CAUSES DAMAGE TO THEIR PROPERTY
- CITY TREES THAT HAVE FALLEN ON PRIVATE PROPERTY ARE THE RESPONSIBILITY OF THE CITY TO CLEAR

WHAT RESIDENTS/BUSINESSES CAN DO

- GET PREPARED!
 - INVESTIGATE PREPAREDNESS TIPS PRIOR TO STORMS (VARIETY OF SOL
 - BE AWARE OF INCOMING STORMS
 - Make a storm, family, business **emergency plan**
 - BUILD OR RESTOCK YOUR EMERGENCY PREPAREDNES:
 - FAMILIARIZE YOURSELF WITH LOCAL EMERGENCY PLANS
 - REGISTER AND/OR STAY TUNED TO LOCAL EMERGENCY ALERTS VIA CELL PHONE, TV, OR RADIO











INFORMATION AND RESOURCES

- SIGN-UP FOR AND STAY CONNECTED WITH:
 - Tune into 1610 AM on your Radio
 - NEXTDOOR RECEIVE REAL-TIME UPL
 - NIXLE 360 RECEIVE REAL-TIME UPDATES F TIXLE
 - Follow PD on Twitter/facebook
 - Uverse Channel 99
 - COMCAST CHANNEL 13

Trim trees or tree limbs that may fall and cause damage.

Secure holdsy ornaments, furniture and decorations on the exterior of your home or business.

If needed use sandbags and plastic sheeting to protect flood-grone entrances to homes.

Have supplies on hand in case of power outlags, such as batteries, water and food that does not need heating. Male sure that cell phones are charged and home shores do not require electricity.

DURING THE STOR!

Orne slowly and carefully. Do not drive through accumulated water, it can be difficult to judge how deep standing water is.

Do not walk through flooded areas

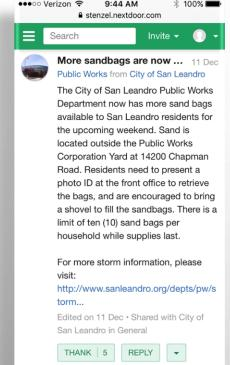
Traffic signals that are flishing red or have no power should be treated as a four way stop.

On not touch downed wires. Contact 911 if you see a wire that is down and sparking.

If you encounter a downed city tree or a blocked roadway contact the Public Works department.

Get Ready

- VISIT CITY'S STORM INFORMATION PAGE FOR HELPFUL PREPARATION TIPS AND CONTACTS
 - HTTP://WWW.SANLEANDRO.ORG/DEPTS/PW/STORM.ASP
- IF YOU EXPERIENCE EMERGENCY FLOODING OR HAZARDS CAUSED BY A DOWNED TREE/LIMB, PLEASE USE THE FOLLOWING CONTACT NUMBERS:
 - During regular business hours (Weekdays, 7 AM to 3:30 PM), call the public works department at 577-3440
 - AFTER HOURS AND ON WEEKENDS/HOLIDAYS, CALL POLICE DISPATCH AT 577-2740
 - Please, Do not call 911 to report flooding unless rising water poses an immediate threat



INFORMATION AND RESOURCES

- SAN LEANDRO POLICE DISPATCHERS WILL BE PRIORITIZING ALL WEATHER-RELATED EMERGENCY CALLS
- SANDBAGS ARE AVAILABLE AT THE PUBLIC WORKS SERVICE CENTER TO CITY RESIDENTS AND BUSINESSES
 - Self-serve (You fill the bags with sand)
 - LIMIT OF 10 BAGS PER HOUSEHOLD OR BUSINESS
 - During business hours, come to PW office for bags; limited supplies are left outside gate after hours and on weekends when a storm is imminent/in progress
 - IF THE CITY TEMPORARILY RUNS OUT OF SAND BAG SUPPLIES OR YOU NEED MORE THAN 10, PRE-FILLED SANDBAGS MAY BE AVAILABLE AT LOCAL HOME IMPROVEMENT STORES





• SERVICE AREA OF 508 SQUARE MILES

- Unincorporated County (exclusive of the Fairview area)
- CITY OF DUBLIN
- CITY OF EMERYVILLE
- CITY OF NEWARK
- CITY OF SAN LEANDRO
- CITY OF UNION CITY
- LAWRENCE BERKELEY NATIONAL LABORATORY
- LAWRENCE LIVERMORE NATIONAL LABORATORY
- ALAMEDA COUNTY REGIONAL EMERGENCY COMMUNICATIONS CENTER
- APPROXIMATELY 394,000 CITIZENS





EMERGENCY OPERATIONS

- 30 Fire Stations
- 26 Engines, 7 Trucks, 1 Heavy Rescue & 4 Battalion Chiefs (24/7)
- 442 Full Time Employees (Fire 403, ACRECC 39)
- 100 RESERVES

SPECIALIZED EQUIPMENT

- 1 Bull Dozer
- 3 Zodiac Rescue Boats & 1 Protector Boat
- 2,500 GALLON WATER TENDER
- STATE CERTIFIED TYPE I HEAVY RESCUE
- STATE CERTIFIED TYPE I HAZARDOUS MATERIALS RESPONSE TEAM



ACFD RESOURCES IN SAN LEANDRO

- DIVISION CHIEF
- Battalion 4
 - 5 ENGINES
 - 2 TRUCKS
 - 21 FIREFIGHTERS & 1 BATTALION CHIEF 24/7
- FIRE PREVENTION
 - 1 Deputy Fire Marshal
 - 1 CODE COMPLIANCE
- PRIMARY ACFD TRAINING FACILITY
 - 4 STAFF CAPTAINS
- Specialized Resources
 - Rescue Boats
 - HAZARDOUS MATERIALS RESPONSE TEAM





COMMUNITY PROVIDED / OFFERED

What ACFD has done / is doing?



GR5

PEP

CERT

TOPIC SPECIFIC



