East 14th Street Triangle and Utility Undergrounding Project

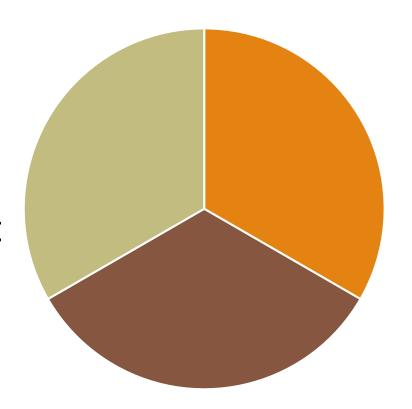
(E. 14th St. from Thornton St. to 150th Ave.)

CITY COUNCIL: JULY 17, 2017

East 14th Street Triangle and Utility UG

3 components

Transportation
Utility Undergrounding
Entryway / Monument



Council Goals:

Maintain and enhance San Leandro's infrastructure

Support and implement programs, activities and strengthen communication that enhances the quality of life and wellness, celebrates the arts and diversity and promotes civic pride

Goal: Relieve congestion SB East 14th St and EB Hesperian

1997:Traffic Study by Rajappan and Meyers

2002: Partial funding via Measure B

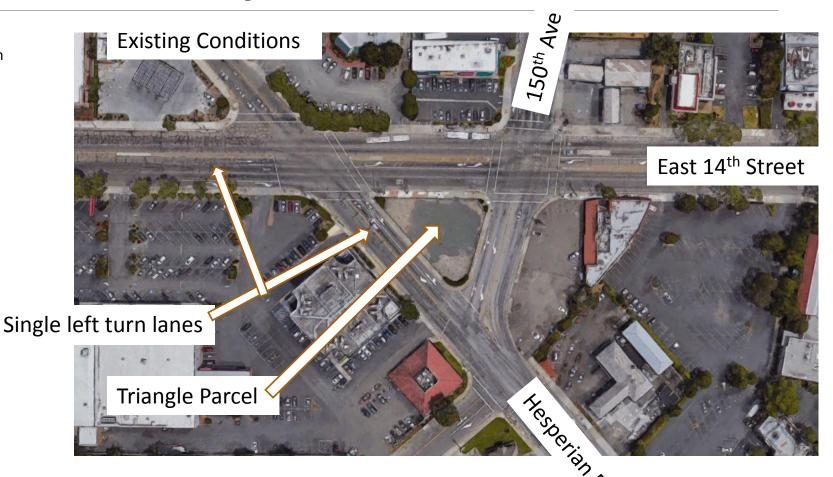
grant

2009: Purchase of triangle parcel

2011: Quality Tune up relocated

2012: Triangle parcel cleared and

remediated



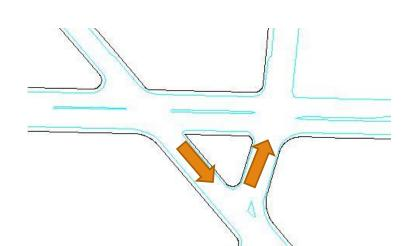
6 Options evaluated in 1997:

The first 3 resulted in reduced capacity

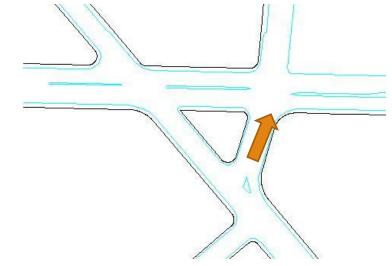
One-Way Hesperian leg



One-Way both 150th and Hesperian legs

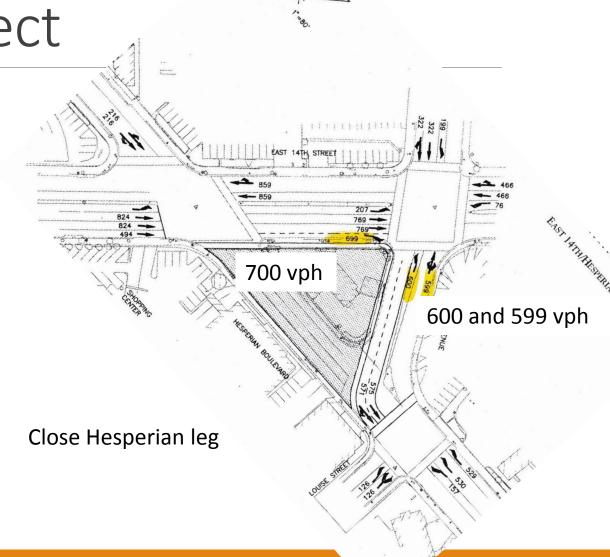


One-Way 150th leg



6 Options evaluated in 1997:

Close Hesperian Leg: This option shows turning movement volume (highlighted) that required additional lanes.

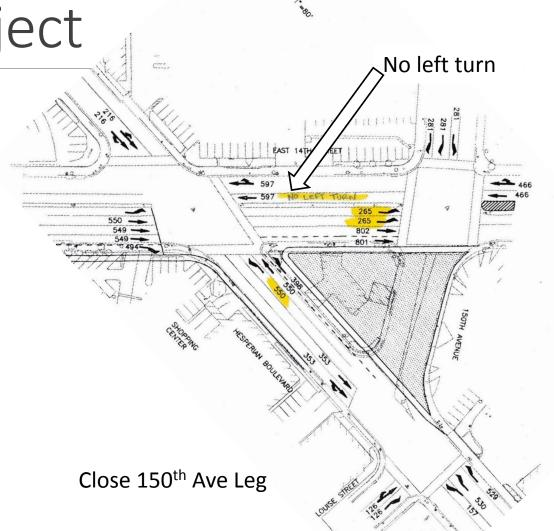


6 Options evaluated in 1997:

Close 150th Avenue Leg:

Due to capacity issues this option shows no left turn from northbound East 14th to Hesperian.

As a result, traffic from 580 destined for Hesperian is diverted to Fairmont. It becomes more difficult to reach Hesperian Blvd between East 14th and Fairmont



Preferred Alternative: Additional turn lanes

- Add 2nd EB left turn lane
 East 14th Street at 150th
 Avenue
- Install 2nd NB left turn lane
 Hesperian Blvd at East 14th
 St
- Road widening



A Utility Project



Underground Utility Project planned for 2020:


2 miles

\$3M City

\$8M PG&E (Rule 20A)

A Utility Project





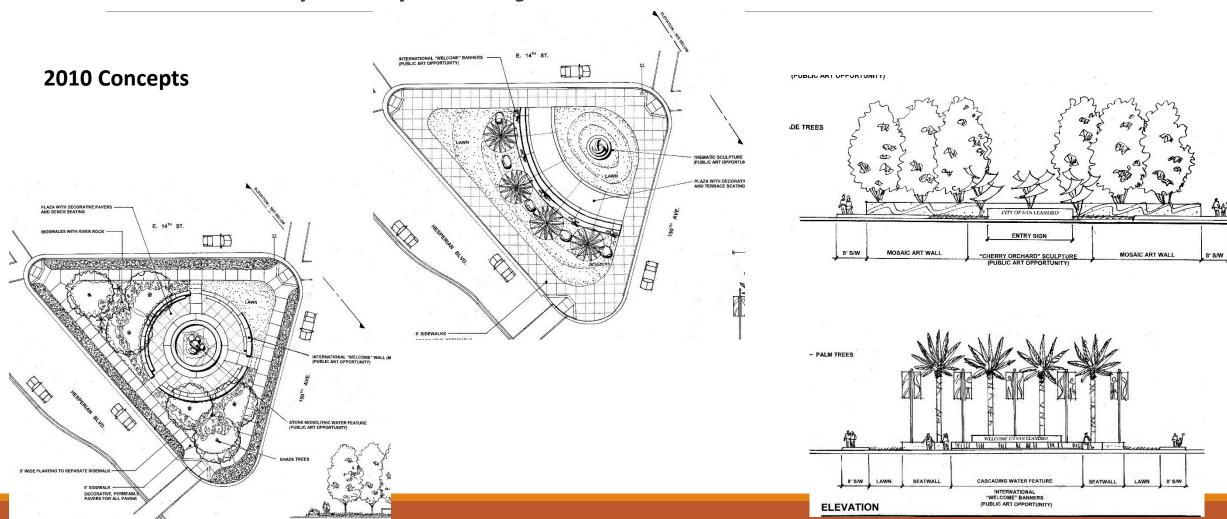
An Entryway Project

2009: Purchased triangle parcel

2010: Entryway
Concepts developed by
John Cahalan –
Landscape Architect



An Entryway Project



An Entryway Project

2010 Preferred Option

Includes:

Landscaping

Irrigation

Art

Monument

Walkways

Seating

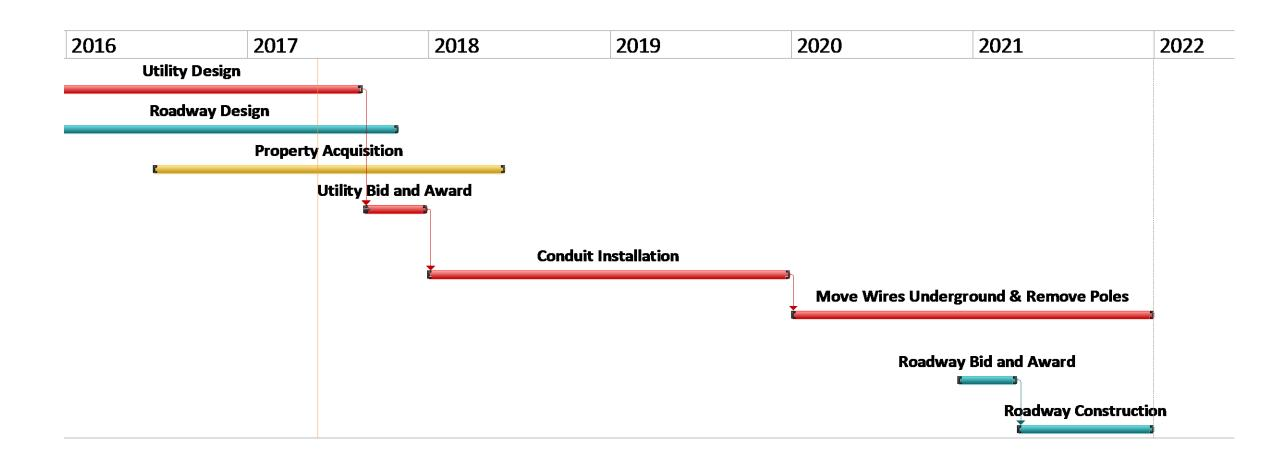
Will revisit during design



Funding

Use	Source	Amount (\$M)	
Transportation	Measure B grant 2002	3.2	
	General Fund	0.4	
	Redevelopment Funds	0.8	
	Unfunded	1.9	Shortfall: Seeking Measure BB grant
Utility	Rule 20A	10.0	
	Developer Fees	2.6	
	Gas Tax	0.5	
	Measure B Streets and Roads	0.4	
Entryway	Redevelopment Funds (ROPS)	0.75	
	Tot	al 20.55	

Timeline



Questions?